IST BASIC RESEARCH PROJECT SHARED COST RTD PROJECT THEME: FET DISAPPEARING COMPUTER COMMISSION OF THE EUROPEAN COMMUNITIES DIRECTORATE GENERAL INFSO PROJECT OFFICER: THOMAS SKORDAS





Global Smart Spaces

Working Document on Gloss Ontology (Revised)

D9 [Part 2]

J. COUTAZ, A. DEARLE, S. DUPUY-CHESSA, G.N.C. KIRBY, C. LACHENAL, R. MORRISON, G. REY, E. ZIRINTSIS

© 2001 GLOSS CONSORTIUM

IST Project Number	IST-2000-26070	Acronym	GLOSS
Full title	Global Smart Spaces		
EU Project officer	Thomas Skordas		

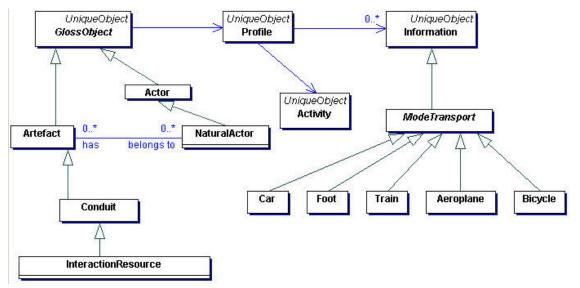
Deliverable	Numbe	er D9	Name					
Task	Numbe	ər T	Name					
Work Package	Numbe	er WP	Name					
Date of delivery	Contra	ctual				Actual		
Code name						Version 1.0	draf	t 🗆 final 🗹
Nature	Prototy	be 🗆 🛛 Rep	ort 🗹 Sp	ecificatio	n 🗆 .	Tool 🗆 Othei	:	
Distribution Type	Public E] Re	stricted 🗹	to: <par< td=""><td>iners></td><th></th><td></td><td></td></par<>	iners>			
Authors (Partner)	J. Coutaz, A. Dearle, S. Dupuy-Chessa, G.N.C. Kirby, C. Lachenal, R. Morrison, G. Rey, E. Zirintsis							
Contact Person	G.N.C.	Kirby						
	Email	graham@c and.ac.uk	lcs.st-	Phone			Fax	
Abstract (for dissemination)	This document describes the Gloss Ontology. The ontology and associated class model are organised into several packages. Section 2 describes each package in detail, while Section 3 contains a summary of the whole ontology.							
Keywords								

1 INTRODUCTION

This document describes the Gloss Ontology. The ontology and associated class model are organised into several packages. Section 2 describes each package in detail, while Section 3 contains a summary of the whole ontology.

2 PACKAGES

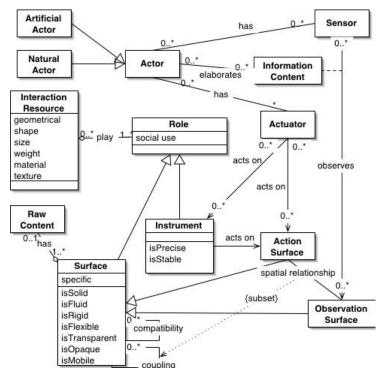
2.1 UNIVERSE



Class Summary	
Activity	Activity that someone or something is doing.
Actor	Representation of a Gloss-enabled actor.
<u>Aeroplane</u>	A mode of transport.
Artefact	An inanimate entity that is significant in the GLOSS universe.
Bicycle	A mode of transport.
Car	A mode of transport.
Conduit	A distinguished artefact that acts as a conduit for information transfer with the GLOSS fabric.
Foot	A mode of transport.
GlossObject	Superclass unifying the concepts of <u>Actor</u> and <u>Artefact</u> .
Information	Arbitrary data in arbitrary format.
ModeTransport	A mode of transport.

Profile	A profile associated with a GLOSS-enabled person.
Train	A mode of transport.

2.2 INTERACTION



Class Summary	
ActionSurface	A subset of a physical surface on which an actor can act directly with actuators and/or indirectly with instruments.
Actor	A system or person.
Actuator	A component that is used by actors to modify the state of an interaction resource.
<u>ArtificialActor</u>	A system.
InformationContent	Information drawn upon by actors to perform computation, built from many sources including raw contents that can be observed from a surface.
Instrument	An object held in the hand by a natural actor to operate a user interface.
InteractionResource	A mediator between an artificial actor and a natural actor, which may serve as an Instrument and/or as a Surface.
NaturalActor	A person.
ObservationSurface	A subset of a physical surface that an actor can observe with sensors.

RawContent	Observed raw contents of a surface.
Role	Superclass unifying the concepts of <u>Surface</u> and <u>Instrument</u> .
Sensor	A component that is used by actors to observe the state of interaction resources.
Surface	A physical surface.

2.2.1 ATTRIBUTES

Attributes		
Surfaces	Because multi-surface interaction is grounded on physicality, we suggest the following (non-exhaustive) list of attributes to characterize surfaces: the geometrical shape (e.g., sphere, polygon, a human face as in Hypermask where computer-generated expressions are projected on a blank mask), size and weight, material (e.g., wood, plastic, vapor, water), color, texture (e.g., homogeneous and smooth), and social use (public, private). Attributes of a surface determine the modalities that are necessary for observing and for acting: Modalities for observation denote the sensors involved in observing the content of a surface. For human actors, these include sight, hearing, etc. Modalities for action denote the classes of actions that are applicable to the surface such as writing, folding, and moving.	
Instruments	Attributes of an instrument are grounded on physicality: shape, size, weight, material, social use (private, sharable, etc.). From these attributes, one infers its modalities for observation (e.g., touch, sight) as well as its modalities for action (e.g., physical/digital ink scribbling, pointing, moving, reshaping, illuminating).	

2.2.2 PROPERTIES

Properties		
Surfaces	 A property is the capability of an entity to fulfill a particular function. In HCI, properties provide a useful structure for design. The <i>solidity/fluidity/nebulosity</i> of a surface is inferred from the material it is made of. Liquid or vapor, it is ephemeral but it can be traversed. For example, a rain curtain on which images are projected, serves as a passage between virtual and real worlds. The <i>rigidity/flexibility</i> of a surface expresses its capacity to change its shape and size. Most interactive surfaces are rigid. However, the electronic paper, from Xerox and MIT, open the way to foldable surfaces. Illuminating Clay, which allows the user to shape a surface made of clay, is another promising approach to non-rigid interactive surfaces. The <i>opacity/transparency</i> of a surface is widely exploited in civil architecture. A transparent surface enriches itself with environmental information. It favours openness while forming a boundary. Windowpanes augmented with piezo-electric transducers allow pedestrians to interact with the shop by tapping. <i>Mobility</i> coupled with <i>lightness</i> and <i>smallness</i> opens the way to new usage. A lightweight small size surface like a PDA can be carried in the hand. If so, it may also serve as a pointing instrument. <i>Writability/erasibility</i> denotes the capacity of a surface to be modified with "write actions" and its capacity to be erased. A public wall is writable but tagging a wall is socially incorrect: it cannot be erased in a simple way. On the other hand, light and sound shows. public-animated walls based on tracking human movements are 	

	 appropriate since they use digital ink, an erasable material. <i>Heterogeneity</i> may enforce partitioning of a surface into areas for actions and areas for observation. For example, the whiteboard area of the GLOSS table affords scribbling, the wooden-look plastic area suggests piling up private paper documents, and the central bright circular area serves as the primary focus for interaction with the system. However, these hypotheses about the affordance of surface heterogeneity need to be verified. <i>Refraction</i> and <i>reflexion</i> of a surface have a direct impact on its <i>observability</i>. In particular, shiny surfaces are nightmare for computer vision based sensors. <i>Reachability</i> denotes whether the surface is physically accessible directly: too high, a surface may not be used for action or may require a dedicated instrument (e.g., a ladder or a laser pointer).
Instruments	Properties of an instrument are measured against the functions expected from the instrument. For example, <i>precision</i> and <i>stability</i> are relevant properties for pointing instruments. Scribbling is concerned with <i>manipulability</i> .

2.2.3 SPATIAL RELATIONSHIPS

 Surfaces, Actors Surfaces, Actors Coupling between surfaces denote their mutual dependency. Two surfaces are coupled when a change of state of one surface scate the impact on the state of the other. The Pick and -Drop presented is one such example. Compatibility between surfaces denote their mutual dependency. Two surfaces are coupled when a change of state of one surface scate the possibility to use them conjointly, by complementarity: tools palettes are displayed on the PDA, the PDA is held in the non dominant hand, the user for a stylus in the dominant hand, and like the painter 	Spatial Relationships		
 complementarity between the PDA and the electronic board is grounded on the differences between their size and weight attributes. Complementarity between surfaces may also rely on the similitude of their attributes to define new functions. Surfaces are composed in a <i>redundant</i> way when they are used simultaneously to accomplish the same task. For example, connecting a Smart Board to the video output of a PC allows users to duplicate the user interface on both the electronic board and the display screen of the PC. Surfaces are functionally <i>equivalent</i> when they can be used alternatively to 	Surfaces,	The purpose of a topology is to describe the location and orientation of entities in a reference coordinate system. Here, the entities of interest are those of our ontology, i.e., the actors, actuators, sensors, instruments, observation and action surfaces involved in a particular interactive situation. The user's position in a multi-surface space matters. For example, the GLOSS circular area can be rotated on user's request by clicking on the white border of the circle. Alternatively, this articulatory task could migrate to the system if GLOSS were able to maintain the location of the user with regard to the table. Similarly, the relative positions of surfaces matter. The orientation of the rendering surfaces relative to the user (e.g., "horizontal" and "vertical") determines the nature of the output modalities. In the Pick-and-Drop example, the user brings a PDA close to an electronic wall-board. In this configuration, the user can pick any information from the PDA and drop it on the board at the location denoted by the PDA position. This capacity to detect proximity provides one way to control surface coupling. Coupling between surfaces denote their mutual dependency. Two surfaces are coupled when a change of state of one surface has an impact on the state of the other. The Pick-and-Drop presented is one such example.	

	role. For example, in a meeting, personal information editing is assigned to PDA's whereas collaborative editing of a document is assigned to the public electronic board.
Instruments	As for surfaces, instruments belong to the topology mentioned earlier, and their relationships can be analysed according to their level of <i>coupling</i> and <i>compatibility</i> . For example in the UJF Magic table, two tokens are coupled by bringing them into contact. When coupled, the user can select physical/digital markings by forming a rectangle with the two tokens, one in each hand. Selected physical markings are digitised. Then, selected markings can be simultaneously resized and rotated using the tokens. Coupling ends when one of the tokens is hidden with the hand.

2.2.4 COUPLING WITH CONTENT

Spatio-temporal coupling and generality/specificity of coupling are concerned with associating interaction resources to information content.

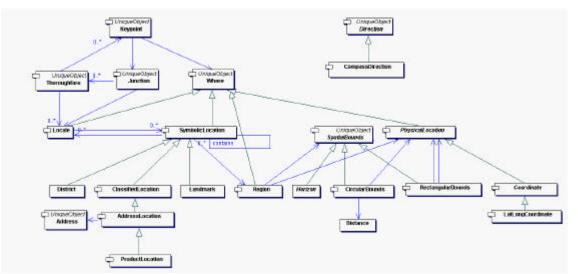
Spatio-temporal Coupling with Content: spatio-temporal coupling between entities defines how these entities are associated in time and space. To illustrate the discussion, let us consider the coupling of instruments and actuators to content (whether it is raw content or informational). Fitzmaurice's observed that in conventional GUIs, the coupling of instruments to logical functions (i.e., information content) is "time-multiplexed": there is only one such instrument attached at a time. As a result, instruments are repeatedly coupled and decoupled to content. With Graspable UIs, the coupling can be "space-multiplexed": different instruments can be attached to different content, each independently (but possibly simultaneously) accessible to the user.

As indicated by our ontology, actuators, such as fingers, can be coupled directly to content without any intermediate instrument. As a generalization of Fitzmaurice's work, we suggest to consider the numbers of actuators, sensors, instruments, and surfaces that can be simultaneously coupled to information content. These numbers can be used as a metric to characterize the system capabilities in relation to human performance and needs. For example, the Magic Table, which is able to track more than 4 tokens at a time, makes possible multi-user interaction.

Genericity/Specifity of Coupling with Content: an interaction resource is generic if it can be coupled to any type of content. The mouse, Fitzmaurice's bricks, The Magic Table tokens, and the GLOSS clicker are generic instruments. The GLOSS table and wall are generic surfaces. Alternatively, an interaction resource is specific when it is dedicated to a particular class of content. Phicons, and more specifically the MIT Dome developed for the Metadesk are specific instruments. In HyperMask, masks which have the shape of a human face, are specific surfaces.

Specificity works by analogy with real world entities. As demonstrated by early work on physical programming (and many others), specificity facilitates understanding and exploration. On the other hand, they are not reusable. They cannot satisfy the scale factor when the number of information types increases. Therefore, the right mix of generic/specific interaction resources needs to be identified in relation to information space and finality of the system.

2.3 SPACE



Class Summary		
Address	A postal address.	
AddressLocation	A <u>ClassifiedLocation</u> with an <u>Address</u> .	
CircularBounds	A 2-D circular bounding region.	
<u>ClassifiedLocation</u>	A <u>SymbolicLocation</u> annotated with additional information.	
CompassDirection	A <u>Direction</u> represented as a bearing in degrees from True North.	
Coordinate	A point represented in some geographical coordinate system, which may be 2- dimensional or 3-dimensional.	
Direction	An orientation represented in some way.	
Distance	Representation of the distance between two Wheres.	
District	A district within a town, city or country.	
Horizon	Region currently perceived by a Gloss user.	
Junction	A junction at which a number of <u>Thoroughfares</u> meet.	
Keypoint	An individual point on a <u>Thoroughfare</u> .	
Landmark	A well-known landmark.	
LatLongCoordinate	A 2-dimensional point represented as degrees latitude and longitude.	
Locale	A logical grouping of <u>SymbolicLocation</u> s.	
PhysicalLocation	A point represented in some way.	
ProductLocation	An <u>AddressLocation</u> where a particular user service may be obtained.	

RectangularBounds	A 2-D rectangular bounding region.
Region	A bounded fixed region of space that may contain or intersect with other regions.
<u>SpatialBounds</u>	A 2-dimensional or 3-dimensional shape bounding a region.
SymbolicLocation	An entity, fixed or moveable, that may contain people, artefacts and other locations.
<u>Thoroughfare</u>	A sequence of <u>Keypoints</u> and related <u>Locales</u> .
Where	Superclass unifying the concepts of <u>PhysicalLocation</u> , <u>Region</u> and <u>SymbolicLocation</u> .

2.3.1 XML REPRESENTATION

The spatial ontology can also be represented as an XML document. Generating XML is required when a location event message has to be transmitted from one artificial actor to another. The XML document conforms to the schema shown below (schema can also be found at <u>http://www-systems.dcs.st-and.ac.uk/gloss/xml/2003-07/locationEvent.xsd</u>):

```
<?xml version="1.0" encoding="iso-8859-1" ?>
<xsd:schema elementFormDefault="qualified"</pre>
  xmlns=http://www-systems.dcs.st-and.ac.uk/gloss/xml/2003-07/
  targetNamespace="http://www-systems.dcs.st-and.ac.uk/gloss/xml/2003-07/"
 xmlns:xsd="http://www.w3.org/2001/XMLSchema">
  <xsd:include schemaLocation="http://www-systems.dcs.st-</pre>
                                and.ac.uk/gloss/xml/2003-07/spaceModel.xsd" />
  <xsd:element name="locationEvent" type="LocationEvent" />
  <xsd:complexType name="LocationEvent">
    <xsd:sequence>
     <!-- ****** Mandatory elements. ****** -->
     <!-- ID of user or artefact being observed; -->
     <xsd:element name="ID" type="ID" />
     <!-- List of previous processing steps for this event; -->
     <xsd:element name="processingSequence">
       <xsd:complexType>
         <xsd:sequence>
           <xsd:element</pre>
                           name="processingStep"
                           maxOccurs="unbounded" minOccurs="0">
            <xsd:complexType>
              <xsd:sequence>
                <xsd:element name="dateTime" type="xsd:dateTime" />
                <xsd:element name="description" type="xsd:string" />
              </xsd:sequence>
            </xsd:complexType>
          </xsd:element>
         </xsd:sequence>
        </xsd:complexType>
     </xsd:element>
     <!-- One or more location observations. -->
     <xsd:element name="observation" minOccurs="1" maxOccurs="unbounded">
       <xsd:complexType>
           <xsd:sequence>
            <!-- *** General location information.**** -->
            <!-- The time at which the observation was made. -->
             <xsd:element name="timeOfObservation" type="xsd:dateTime" />
            <!-- The location. -->
            <xsd:element name="where" type="Where" />
            <!-- ****** Optional elements from here onward. ***** -->
```

PAGE 10/26

```
<!-- Altitude. -->
           <xsd:element minOccurs="0" maxOccurs="1" name="altitude"</pre>
                                                            type="Altitude" />
           <!-- Speed. -->
           <xsd:element minOccurs="0" maxOccurs="1" name="speed"</pre>
                                                            type="Speed" />
           <!-- Course: direction of current travel (true bearing). -->
           <xsd:element minOccurs="0" maxOccurs="1" name="course"</pre>
                                                            type="Bearing" />
           <!-- Current magnetic variation from true north. -->
           <xsd:element minOccurs="0" maxOccurs="1" name="magneticVariation"</pre>
                                                           type="Bearing" />
           <!-- ****** GPS-specific information. ****** -->
           <!-- The number of satellites visible, from 0 to 12 inclusive. -->
           <xsd:element minOccurs="0" maxOccurs="1" name="satellitesVisible">
              <xsd:simpleType>
                <xsd:restriction base="xsd:integer">
                    <xsd:minInclusive value="0" />
                    <xsd:maxInclusive value="12" />
                </xsd:restriction>
              </xsd:simpleType>
           </xsd:element>
           <!-- Dilution of precision. -->
           <xsd:element minOccurs="0" maxOccurs="1" name="PDOP"</pre>
                                                           type="xsd:float" />
           <!-- Horizontal dilution of precision. -->
           <xsd:element minOccurs="0" maxOccurs="1" name="HDOP"</pre>
                                                            type="xsd:float" />
           <!-- Vertical dilution of precision. -->
           <xsd:element minOccurs="0" maxOccurs="1" name="VDOP"</pre>
                                                           type="xsd:float" />
           <!-- Estimated horizontal error in metres. -->
           <xsd:element minOccurs="0" maxOccurs="1" name="HPE"</pre>
                                                            type="xsd:float" />
           <!-- Estimated vertical error in metres. -->
           <xsd:element minOccurs="0" maxOccurs="1" name="VPE"</pre>
                                                            type="xsd:float" />
         </xsd:sequence>
     </xsd:complexType>
   </xsd:element>
 </xsd:sequence>
</xsd:complexType>
```

```
</xsd:schema>
```

The various different XML representations of the spatial ontology which are also used in the above schema are defined as shown below (the type definitions can be found at <u>http://www-systems.dcs.st-and.ac.uk/gloss/xml/2003-07/spaceModel.xsd</u>):

```
</xsd:complexType>
 <xsd:complexType name="SymbolicLocation">
     <xsd:sequence>
       <xsd:choice minOccurs="0" maxOccurs="1">
          <xsd:element name="classifiedLocation" type="ClassifiedLocation" />
          <xsd:element name="landmark" type="xsd:string" />
           <xsd:element name="district" type="xsd:string" />
       </xsd:choice>
       <re><xsd:element name="information" type="Information" />
       <re><xsd:element name="region" type="Region" />
       <xsd:element name="locale" minOccurs="0" maxOccurs="unbounded"</pre>
                                                             type="Locale" />
       <re><rsd:element name="fixed" type="xsd:boolean" /></re>
     </xsd:sequence>
 </xsd:complexType>
 <xsd:complexType name="PhysicalLocation">
     <xsd:choice minOccurs="0" maxOccurs="1">
       <xsd:element name="coordinate" type="Coordinate" />
     </xsd:choice>
 </xsd:complexType>
 <xsd:complexType name="Region">
     <xsd:sequence>
       <xsd:element name="distinguishedPoint" type="PhysicalLocation" />
       <re><rsd:element name="bounds" type="SpatialBounds" /></re>
     </xsd:sequence>
 </xsd:complexType>
 <xsd:complexType name="SpatialBounds">
     <xsd:choice minOccurs="0" maxOccurs="1">
       <xsd:element name="horizon" type="xsd:string" />
       <xsd:element name="circularBounds" type="CircularBounds" />
       <xsd:element name="rectangularBounds" type="RectangularBounds" />
     </xsd:choice>
 </xsd:complexType>
  <xsd:complexType name="CircularBounds">
     <xsd:sequence>
       <xsd:element name="centre" type="PhysicalLocation" />
       <xsd:element name="radius" type="Distance" />
     </xsd:sequence>
 </xsd:complexType>
 <xsd:complexType name="RectangularBounds">
     <xsd:sequence>
       <xsd:element name="topLeft" type="PhysicalLocation" />
       <re><rsd:element name="bottomRight" type="PhysicalLocation" /></r>
     </xsd:sequence>
 </xsd:complexType>
 <xsd:complexType name="Coordinate">
     <xsd:choice minOccurs="0" maxOccurs="1">
          <xsd:element name="latLongCoordinate" type="LatLongCoordinate" />
     </xsd:choice>
 </xsd:complexType>
 <xsd:complexType name="LatLongCoordinate">
     <xsd:sequence>
          <xsd:element name="latitude" type="Latitude" />
           <xsd:element name="longitude" type="Longitude" />
     </xsd:sequence>
 </xsd:complexType>
 <!-- Latitude in degrees from -90 to 90 inclusive. Negative latitudes are in
the southern hemisphere; positive latitudes are in the northern hemisphere.-->
 <xsd:simpleType name="Latitude">
     <xsd:restriction base="xsd:double">
           <xsd:minInclusive value="-90" />
           <xsd:maxInclusive value="90" />
     </xsd:restriction>
 </xsd:simpleType>
```

PAGE 12/26

```
<!-- Longitude in degrees from -180 to 180 inclusive. Negative longitudes
are west of Greenwich; positive longitudes are east of Greenwich. -->
  <xsd:simpleType name="Longitude">
     <xsd:restriction base="xsd:double">
           <re><xsd:minInclusive value="-180" />
           <xsd:maxInclusive value="180" />
     </xsd:restriction>
  </xsd:simpleType>
  <!-- Altitude in specified units (M:metres or F:feet, default metres). -->
  <xsd:complexType name="Altitude">
     <xsd:simpleContent>
           <xsd:extension base="xsd:double">
                <re><rsd:attribute default="M" name="unit" use="optional">
                      <xsd:simpleType>
                           <xsd:restriction base="xsd:string">
                                 <xsd:enumeration value="F" />
                                 <xsd:enumeration value="M" />
                           </xsd:restriction>
                      </xsd:simpleType>
                </xsd:attribute>
           </xsd:extension>
     </xsd:simpleContent>
  </xsd:complexType>
  <xsd:complexType name="Distance">
           <xsd:simpleContent>
                <xsd:extension base="NonNegativeDouble">
                      <xsd:attribute default="m" name="unit" use="optional">
                           <xsd:simpleType>
                                 <xsd:restriction base="xsd:string">
                                      <xsd:enumeration value="m" />
                                      <xsd:enumeration value="km" />
                                      <xsd:enumeration value="miles" />
                                       <xsd:enumeration value="nautical miles" />
                                 </xsd:restriction>
                           </xsd:simpleType>
                      </xsd:attribute>
                </xsd:extension>
           </xsd:simpleContent>
  </xsd:complexType>
  <xsd:complexType name="Speed">
     <xsd:simpleContent>
           <xsd:extension base="NonNegativeDouble">
                <xsd:attribute default="knots" name="unit" use="optional">
                      <xsd:simpleType>
                           <xsd:restriction base="xsd:string">
                                 <xsd:enumeration value="m/s" />
                                 <xsd:enumeration value="km/h" />
                                 <re><rsd:enumeration value="miles/h" /></re>
                                 <xsd:enumeration value="knots" />
                           </xsd:restriction>
                      </xsd:simpleType>
                </xsd:attribute>
           </xsd:extension>
     </xsd:simpleContent>
  </xsd:complexType>
  <!-- Bearing from 0 to 360 inclusive. -->
  <xsd:simpleType name="Bearing">
     <xsd:restriction base="xsd:double">
           <re><xsd:minInclusive value="0" />
           <xsd:maxInclusive value="360" />
     </xsd:restriction>
  </xsd:simpleType> <!-- Used for quantities that cannot be negative. -->
  <xsd:simpleType name="NonNegativeDouble">
     <xsd:restriction base="xsd:double">
           <xsd:minInclusive value="0" />
```

PAGE 13/26

```
</xsd:restriction>
  </xsd:simpleType>
  <!-- Email address must contain at least one character before an '@', and at
least one '.' within the following domain. -->
  <xsd:simpleType name="EmailAddress">
     <xsd:restriction base="xsd:string">
           <xsd:pattern value="[^@]+@[^.]+\..+" />
     </xsd:restriction>
  </xsd:simpleType>
  <!-- Phone number must begin with '+' followed by only digits or spaces. -->
  <xsd:simpleType name="PhoneNumber">
     <xsd:restriction base="xsd:string">
           <xsd:pattern value="\+[0-9 ]*" />
     </xsd:restriction>
  </xsd:simpleType>
  <!-- ID of user or artefact being observed: arbitrary bitstring which may or
may not be unique. -->
  <xsd:complexType name="ID">
     <xsd:choice>
           <xsd:element name="bitString" type="xsd:string" />
           <!-- Globally unique ID of user or artefact being observed. -->
           <xsd:element name="GUID" type="xsd:string" />
           <!-- Phone number of user or artefact being observed. -->
           <xsd:element name="phone" type="PhoneNumber" />
           <!-- Email address of user or artefact being observed. -->
           <xsd:element name="email" type="EmailAddress" />
     </xsd:choice>
  </xsd:complexType>
  <xsd:complexType name="Information">
     <xsd:sequence>
           <xsd:element maxOccurs="unbounded" minOccurs="0" name="info"</pre>
                                                              type="xsd:string" />
           <xsd:element maxOccurs="unbounded" minOccurs="0" name="link"</pre>
                                                              type="xsd:anyURI" />
     </xsd:sequence>
  </xsd:complexType>
  <xsd:complexType name="Classification">
     <xsd:sequence>
           <xsd:element maxOccurs="unbounded" minOccurs="1"</pre>
                                 name="classificationType" type="xsd:string" />
     </xsd:sequence>
  </xsd:complexType>
  <xsd:complexType name="Address">
     <xsd:sequence>
           <xsd:element minOccurs="0" maxOccurs="1" name="nameNumber"</pre>
                                                        type="xsd:string" />
           <xsd:element minOccurs="0" maxOccurs="1" name="street"</pre>
                                                        type="xsd:string" />
           <xsd:element minOccurs="0" maxOccurs="1" name="town"</pre>
                                                        type="xsd:string" />
           <xsd:element minOccurs="0" maxOccurs="1" name="county"</pre>
                                                        type="xsd:string" />
           <xsd:element minOccurs="0" maxOccurs="1" name="postCode"</pre>
                                                        type="xsd:string" />
           <xsd:element minOccurs="0" maxOccurs="1" name="webAddress'</pre>
                                                        type="xsd:anyURI" />
           <xsd:element minOccurs="0" maxOccurs="1" name="email"</pre>
                                                        type="EmailAddress" />
     </xsd:sequence>
  </xsd:complexType>
  <xsd:complexType name="Locale">
     <xsd:sequence>
           <xsd:element maxOccurs="1" minOccurs="0" name="parent"</pre>
                                                        type="Locale" />
           <xsd:element maxOccurs="unbounded" minOccurs="0"</pre>
```

```
name="classification" type="Classification" />
           <xsd:element maxOccurs="unbounded" minOccurs="0" name="contents"</pre>
                                                       type="SymbolicLocation" />
           <xsd:element maxOccurs="unbounded" minOccurs="0" name="neighbours"</pre>
                                                       type="Locale" />
           <xsd:any maxOccurs="unbounded" minOccurs="0" />
     </xsd:sequence>
 </xsd:complexType>
 <xsd:complexType name="ClassifiedLocation">
     <xsd:sequence>
           <xsd:choice minOccurs="0" maxOccurs="1">
                <xsd:element name="addressLocation" type="AddressLocation" />
           </xsd:choice>
           <xsd:element maxOccurs="unbounded" minOccurs="0"</pre>
                           name="classification" type="Classification" />
           <re><xsd:element name="description" type="xsd:string" />
     </xsd:sequence>
 </xsd:complexType>
 <xsd:complexType name="AddressLocation">
     <xsd:sequence>
           <xsd:choice minOccurs="0" maxOccurs="1">
                <xsd:element name="productLocation" type="ProductLocation" />
           </xsd:choice>
           <xsd:element name="address" type="Address" />
     </xsd:sequence>
 </xsd:complexType>
 <xsd:complexType name="ProductLocation">
     <xsd:sequence>
           <xsd:element name="openTime" type="xsd:time" />
           <xsd:element name="closeTime" type="xsd:time" />
     </xsd:sequence>
 </xsd:complexType>
</xsd:schema>
```

Below are examples of XML documents that conform to the schema specified above and represent various location events encapsulating the spatial ontology. Each of the messages makes different use of the spatial ontology: the first two use a coordinate, whereas the third uses a region.

<u>Example 1</u>

```
<?xml version="1.0" encoding="ISO-8859-1"?>
<locationEvent xmlns=http://www-systems.dcs.st-and.ac.uk/gloss/xml/2003-07/</pre>
 xmlns:xsi=http://www.w3.org/2001/XMLSchema-instance
 xsi:schemaLocation="http://www-systems.dcs.st-and.ac.uk/gloss/xml/2003-07/
     http://www-systems.dcs.st-and.ac.uk/gloss/xml/2003-07/locationEvent.xsd">
     <TD>
       <email>graham@dcs.st-and.ac.uk</email>
     </TD>
     <processingSequence></processingSequence></processingSequence>
     <observation>
           <timeOfObservation>2003-05-16T18:31:59</timeOfObservation>
           <where>
                 <physicalLocation>
                      <coordinate>
                            <latLongCoordinate>
                                  <latitude>56.340232849121094</latitude>
                                  <longitude>-2.86754378657099878</longitude>
                            </latLongCoordinate>
                      </coordinate>
                 </physicalLocation>
           </where>
     </observation>
```

</locationEvent>

Example 2

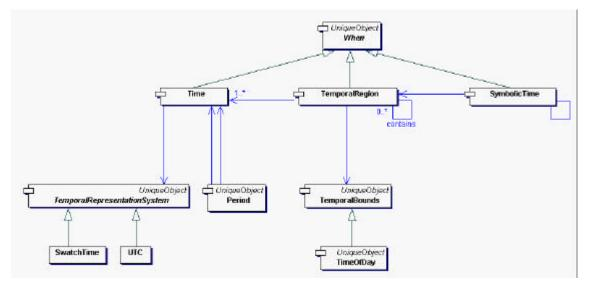
```
<?xml version="1.0" encoding="ISO-8859-1"?>
<locationEvent xmlns="http://www-systems.dcs.st-and.ac.uk/gloss/xml/2003-07/"</pre>
 xmlns:xsi="http://www.w3.org/2001/XMLSchema-instance"
 xsi:schemaLocation="http://www-systems.dcs.st-and.ac.uk/gloss/xml/2003-07/
     http://www-systems.dcs.st-and.ac.uk/gloss/xml/2003-07/locationEvent.xsd">
     <ID>
       one>+447941615809
     </ID>
     <processingSequence>
          <processingStep>
                <dateTime>2003-05-16T18:31:59</dateTime>
                <description>processed on PDA</description>
          </processingStep>
     </processingSequence>
     <observation>
          <timeOfObservation>2003-05-16T18:31:59</timeOfObservation>
          <where>
                <physicalLocation>
                     <coordinate>
                           <latLongCoordinate>
                                <latitude>56.340232849121094</latitude>
                                 <longitude>-2.86754378657099878</longitude>
                           </latLongCoordinate>
                      </coordinate>
                </physicalLocation>
          </where>
          <altitude unit ="F">123.45</altitude>
          <speed>35.1</speed>
          <course>45</course>
           <magneticVariation>3.8</magneticVariation>
          <satellitesVisible>05</satellitesVisible>
          <PDOP>1.5</PDOP>
          <HDOP>1.5</HDOP>
          <VDOP>1.5</VDOP>
           <HPE>15.0</HPE>
          <VPE>15.0</VPE>
     </observation>
</locationEvent>
```

<u>Example 3</u>

```
<?xml version="1.0" encoding="ISO-8859-1"?>
<locationEvent xmlns="http://www-systems.dcs.st-and.ac.uk/gloss/xml/2003-07/"</pre>
 xmlns:xsi="http://www.w3.org/2001/XMLSchema-instance"
  xsi:schemaLocation="http://www-systems.dcs.st-and.ac.uk/gloss/xml/2003-07/
     http://www-systems.dcs.st-and.ac.uk/gloss/xml/2003-07/locationEvent.xsd">
     <TD>
       <bitString>graham</bitString>
     </ID>
     <processingSequence>
           <processingStep>
                <dateTime>2003-05-16T18:31:59</dateTime>
                <description>processed on PDA</description>
           </processingStep>
           <processingStep>
                <dateTime>2003-05-16T18:32:01</dateTime>
                <description>routed through node 18B6</description>
           </processingStep>
```

```
<processingStep>
                <dateTime>2003-05-16T18:32:02.42</dateTime>
                <description>received on server</description>
           </processingStep>
     </processingSequence>
     <observation>
           <timeOfObservation>2003-05-16T18:31:59</timeOfObservation>
           <where>
                <region>
                     <distinguishedPoint>
                           <coordinate>
                                 <latLongCoordinate>
                                      <latitude>56.340232849121094</latitude>
                                      <longitude>-2.8675437865709987</longitude>
                                 </latLongCoordinate>
                           </coordinate>
                     </distinguishedPoint>
                     <bounds>
                       <circularBounds>
                        <centre>
                         <coordinate>
                          <latLongCoordinate>
                           <latitude>56.3402328491210234</latitude>
                           <longitude>-2.8675437865709945453</longitude>
                          </latLongCoordinate>
                         </coordinate>
                        </centre>
                        <radius unit="miles">1</radius>
                       </circularBounds>
                     </bounds>
                </region>
           </where>
           <altitude>123.45</altitude>
           <satellitesVisible>05</satellitesVisible>
           <PDOP>1.5</PDOP>
     </observation>
</locationEvent>
```

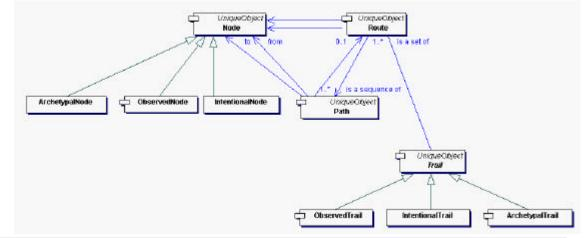
2.4 TIME



Class Summary	
Period	A contiguous period of time.
SwatchTime	Swatch temporal system.
SymbolicTime	A time instant, period or set of periods.
TemporalBounds	Temporal analogy to <u>SpatialBounds</u> : a set of one or more <u>Period</u> s.
TemporalRegion	A set of time periods.
TemporalRepresentationSystem	A system for representing time.
<u>Time</u>	A point in time expressed using a particular representation system.
TimeOfDay	A time of day expressed without reference to any particular day.
UTC	UTC temporal system.
When	Superclass unifying the concepts of <u>Time</u> , <u>SymbolicTime</u> , and <u>TemporalRegion</u> .

2.5 METAPHORS

2.5.1 CLASS DIAGRAM



Class Summary	
<u>ArchetypalNode</u>	An individual node within an archetypal trail.
ArchetypalTrail	A route between two Wheres, with optional multiple sub-routes.
IntentionalNode	An individual node within an IntentionalTrail.
IntentionalTrail	An unordered set of locations, regions or coordinates, with associated information, linked by theme.

Node	An individual node within an ArchetypalTrail or IntentionalTrail.
ObservedNode	An individual observation within an ObservedTrail.
<u>ObservedTrail</u>	An ordered sequence (a snail trail) of observations of a <u>Person</u> or <u>Artefact</u> , each recording a time (a <u>When</u>), a place (a <u>Where</u>) and optionally some additional information.
Path	A path between two Wheres.
Route	A sequence of <u>Path</u> s linking a start Where and an end Where.
Trail	Abstract superclass for various trail classes.

3 COMBINED ONTOLOGY

ActionSurface	A subset of a physical surface on which an actor can act directly with actuators and/or indirectly with instruments.	
Activity	Activity that someone or something is doing.	
Actor	A system or person.	
Actuator	A component that is used by actors to modify the state of an interaction resource.	
Aeroplane extends ModeTransport	A mode of transport.	
Address	A postal address.	
AddressLocation extends ClassifiedLocation	A ClassifiedLocation with an Address.	
ArchetypalNode	An individual node within an ArchetypalTrail.	
ArchetypalTrail extends Trail	 A directed graph of locations, regions or coordinates, together with associated information and a recommended order for visiting them. The trail is a graph rather than a sequence since it may contain alternative sub-routes, for example to cater for different modes of transport or other user preferences. Example instances include: a route from St Andrews to Grenoble; a recommended order to visit Scottish Whisky Distilleries. An archetypal trail might be distilled from a number of observational trails. It has no intrinsic time dimension, although information about travel times between nodes could be included.	
Artefact extends GlossObject	 An inanimate entity that is significant in the GLOSS universe. Example instances include: a building; a road junction; a projection screen. 	
ArtificalActor	A system.	
Bicycle extends ModeTransport	A mode of transport.	
Bounds	 A 2-dimensional or 3-dimensional shape bounding a region. Example instances include: a regular shape; an arbitrary polygon 	
Car extends ModeTransport	A mode of transport.	
CircularBounds extends SpatialBounds	A 2-D circular bounding region.	

ClassifiedLocation extends SymbolicLocation	A SymbolicLocation annotated with additional information.
CompassDirection extends Direction	A <i>Direction</i> represented as a bearing in degrees from True North.

	A distinguished artefact that acts as a conduit for information transfer with the GLOSS fabric. A conduit may optionally be associated with a person. Example instances include:
Conduit extends Artefact	• a PDA;
	• a mobile phone;
	 a car radio; a display screen;
	 a Java button.
	A point represented in some geographical coordinate system, which may be 2-dimensional or 3-dimensional. Example instances include:
Coordinate extends Where	• the position of the first tee on the Old Course, St Andrews, expressed as [latitude, longitude, height];
	• grid reference 781490 on British Ordnance Survey sheet 51.
Direction	An orientation represented in some way.
Distance	Representation of the distance between two Wheres.
District extends SymbolicLocation	A district within a town, city or country.
Foot extends ModeTransport	A mode of transport.
abstract GlossObject	Superclass unifying the concepts of <i>Person</i> and <i>Artefact</i> . It represents any identity that is part of or tracked within the GLOSS fabric. A <i>GlossObject</i> may be interrogated for its most recent known position.
public Horizon	Region currently perceived by a Gloss user.
Information	Arbitrary data in arbitrary format.
InformationContent	Information drawn upon by actors to perform computation, built from many sources including raw contents that can be observed from a surface.
Instrument	An object held in the hand by a natural actor to operate a user interface.
IntentionalNode	An individual node within an IntentionalTrail.
	An unordered set of locations, regions or coordinates, with associated information, linked by theme. There may be a number of ordered routes through the set. Example instances include:
IntentionalTrail extends Trail	• a Scotch Whisky Trail
	• a Fife Tourist Trail
	• the sites of the GLOSS consortium
	An intentional trail has no intrinsic time dimension, although information about travel times between nodes could be included.
InteractionResource	A mediator between an artificial actor and a natural actor, which may serve as an Instrument and/or as a Surface.

Junction	A junction at which a number of <i>Thoroughfares</i> meet.
Keypoint	An individual point on a <i>Thoroughfare</i> .
Landmark extends SymbolicLocation	A well-known landmark.
LatLongCoordinate extends Coordinate	A 2-dimensional point represented as degrees latitude and longitude.
Locale	 A logical grouping of <i>SymbolicLocations</i>. Example instances include: a whisky locale in Speyside; a tourism locale in North East Fife.
abstract ModeTransport extends Information	 A mode of transport. Example instances include: car; train; aeroplane; bicycle; on foot.
NaturalActor	A person.
Node	 An individual node within an <i>ArchetypalTrail</i> or <i>IntentionalTrail</i>. Example instances include: location Edinburgh Airport; coordinate British OS NM278162, which is the position of the entrance to the Talisker Distillery. Whisky has been produced here since 1834.
ObservationSurface	A subset of a physical surface that an actor can observe with sensors.
ObservedNode extends Node	 An individual observation within an <i>ObservedTrail</i>. Example instances include: Graham Kirby was at location Sabena SN2069 at 14:17 UTC on 2nd May 2001, at which point drinks were served. Sabena SN2069 was at coordinate 2.34E 51.92N 8000m at 15:17 Central European Time on 2/5/01
ObservedTrail extends Trail	 An ordered sequence (a snail trail) of observations of a <i>Person</i> or <i>Artefact</i>, each recording a time, a place (coordinate, region or location) and optionally some additional information. Example instances include: an observational trail recording the travel of a person from St Andrews to Grenoble; an observational trail recording the travel of a train along a route on a particular day. The individual observations comprising an observational trail might be recorded automatically at fixed time or spatial intervals; manually by user intervention; and/or automatically whenever the observed entity comes into proximity with designated places.

Path	Represents a path between two Wheres.
Period	A contiguous period of time.
PhysicalLocation extends Where	A point represented in some way.
ProductLocation extends AddressLocation	An <i>AddressLocation</i> where a particular user service may be obtained.
Profile	 A profile associated with a GLOSS-enabled person. Example attributes may include: current mode of transport; e.g. on foot, car, hovercraft, etc.; food preferences; personal interests.
RawContent	Observed raw contents of a surface.
RectangularBounds extends Bounds	A 2-D rectangular bounding region.
Region extends Where	 A bounded fixed region of space that may contain or intersect with other regions. A region may be 2-dimensional or 3-dimensional. It is fixed relative to some geographical coordinate system. Example instances include: the bounds of the Old Course, St Andrews; the triangle bounded by Dublin, Glasgow and St Andrews; the volume occupied by the Livingstone Tower, Strathclyde.
Role	Superclass unifying the concepts of <u>Surface</u> and <u>Instrument</u> .
Route	A sequence of <i>Paths</i> linking a start <i>Where</i> and an end <i>Where</i> .
Sensor	A component that is used by actors to observe the state of interaction resources.
SpatialBounds	A 2-dimensional or 3-dimensional shape bounding a region.
Surface	A physical surface.
SwatchTime	Swatch temporal system.
	An entity, fixed or moveable, that may contain people, artefacts and other locations. A location occupies a region, which may vary over time for a moveable location. Example instances include:
SymbolicLocation extends Where	 a train (moveable); a car (moveable); a bus-stop (fixed); a room (fixed); an airport (fixed); a logical thing filling a defined 3-D space.
SymbolicTime extends When	A time instant, period or set of periods.
TemporalBounds	Temporal analogy to <i>SpatialBounds</i> : a set of one or more <i>Periods</i> .
TemporalRegion extends When	A set of time periods.

TemporalRepresentationSystem	A system for representing time.
Thoroughfare	A sequence of <i>Keypoints</i> and related <i>Locales</i> .
Time extends When	A point in time expressed using a particular representation system.
TimeOfDay	A time of day expressed without reference to any particular day.
Trail	Abstract superclass for various trail classes.
Train extends ModeTransport	A mode of transport.
UTC	UTC temporal system.
abstract When	Superclass unifying the concepts of <i>Time</i> , <i>SymbolicTime</i> , and <i>TemporalRegion</i> .
	Superclass unifying the concepts of <i>Coordinate</i> , <i>Region</i> and <i>Location</i> . The rationale is that in some contexts we may be interested in any one of:
abstract Where	 a point position; a physical fixed region;
	• a logical location.
	For example, depending on the underlying hardware technology a person might be tracked to a point (e.g. GPS), a region (e.g. GSM) or a location (e.g. active badge in a building or train).

4 REFERENCES

- Bérard F., "Vision par Ordinateur pour l'Interaction Homme-Machine Fortement Couplée". Thèse de doctorat, Université Joseph Fourier, Novembre 1999<u>http://iihm.imag.fr/publs/1999/THESE1999_Berard.pdf</u>
- Brumitt B., Shafer, S. "Better Living Through Geometry." Personal and Ubiquitous Computing 2001. Vol 5.1 Springer.
- Calvary G., Coutaz J., Thevenin. D. "A Unifying Reference Framework for the Development of Plastic User Interfaces". *IFIP WG2.7 (13.2) Working Conference, EHCI01*, Toronto, May 2001, Springer Verlag Publ., LNCS 2254, M. Reed Little, L. Nigay Eds, p. 173-192.
- Card S., Moran T., Newell A. The Psychology of Human-Computer Interaction, Chap. 2. The Human Information Processor, Lawrence Erlbaum Ass. Publ., 1983.
- Coad P., "Object-Oriented Patterns", Communication of the ACM, 35(9), Sept. 1992.
- Coutaz J., Lachenal C., Rey, G. "Initial Reference Framework for Multi-surface Interaction", *Deliverables D17*, Project GLOSS IST-2000-26070, Sept. 2002.

Crowley J., Coutaz J., Bérard F. "Things that see: Machine Perception for Human Computer Interaction", *Communications of the ACM*, ACM, Vol 43 (3), March 2000, p. 54-64.

- Deflin E., Weill A., Conkar V. "Communicating Clothes: Optical Fiber Fabric for a New Flexible Display", Proc. Avantex Symposium ,13-15 Mai 2002, Frankfurt
- Fitzmaurice G., Ishii H., Buxton W. "Bricks: Laying the Foundations for Graspable User Interfaces". In Proc. of the ACM conf. On Human Factors in Computer Human Interaction (CHI95), ACM, 1995, p. 442-449.
- Harrison, B. L., Fishkin, K. P., Gujar, A., Mochon C., Want, R. "Squeeze me, Hold me, Tilt Me ! An exploration of Manipulative User Interface". In Proc. ACM conference on Computer Human Interaction (CHI98), ACM, p. 17-24.
- Hourcade J., Bederson B. "Architecture and Implementation of a Java Package for Multiple Input Devices (MID)", 1999, Available at: <u>http://www.cs.umd.edu/hcil/mid/</u>
- Ishii H., Kobayashi M., Grudin J. "Integration of Interpersonal Space and Shared Workspace: Clearboard Design and Experiments". Proceedings Computer Supported Collaborative Work, CSCW 92, ACM, Nov. 1992, p. 33-50.
- Ishii H., Ullmer, B. "Tangible Bits: Towards Seamless Interfaces between People, Bits and Atoms". In Proc. of the ACM conf. On Human Factors in Computer Human Interaction (CHI97), ACM, 1997, p. 234-241.
- Jacob R., Ishii H., Pangaro G. Patten J. "A Tangible Interface for Organizing Information using a Grid.". In Proc. of the ACM conf. On Human Factors in Computer Human Interaction (CHI2002), ACM, 2002, p. 339-346.
- Jiang C., Steenkiste P. "A Hybrid Location Model with a Computable Location Identifier for Ubiquitous Computing". In Proc. of the 4th International Conference on Ubiquitous Computing (Ubicomp 2002), Springer, LNCS 2498, p. 246-263.
- Johanson B., Fox A., Winograd T. "The Interactive Workspace Project: Experiences with Ubiquitous Computing Rooms", *IEEE Pervasive Computing Magazine*, 1(2), April-June 2002.
- Koleva B., Schnädelbach H., Benford S., Greenhalgh C. "Traversable Interfaces Between real and Virtual Worlds". In Proc. of the ACM conf. On Human Factors in Computer Human Interaction (CHI2000), ACM, 2000, p. 233-240.
- Konomi S., Müller-Tomfelde C., Streitz N. "Passage: Physical Transportation of Digital Information in Cooperative Buildings". In Proceedings of the Second International Workshop (CoBuild'99), Cooperative Buildings -Integrating Information, Organizations, and Architecture, Streitz N., Siegel J., Hartkopf V., Konomi S. (Eds.), LNCS 1670, Heidelberg, Germany, Springer, 1999. p. 45-54. ISBN 3-540-66596-X
- Maynes-Aminzade D., Pausch R., Seitz S. "Techniques for Interactive Audience Participation". In Proc. IEEE 4th International Conference on Multimodal Interfaces (ICMI02), Pittsburh, Oct. 2002.
- Montemayor J., Druin A., Farber A., Simms S., Churaman W., D'Amour A. "Physical Programming: Designing Tools for Children to Create Physical Interactive Environments". In Proc. of the ACM conf. On Human Factors in Computer Human Interaction (CHI2002), ACM, Minneapolis, Minnesota, 2002, p. 299-306.
- Myers B., Stiel H., Gargiulo R. "Collaboration Using Multiple PDAs Connected to a PC". Proceedings Computer Supported Collaborative Work, CSCW98, ACM, 1998, Seattle, WA. p. 285-294.
- Pangaro G., Maynes-Aminzade D., Ishii H. "The Actuated Workbench: Computer-Controlled Actuation in Tabletop Tangible Interfaces". In Proceedings of User Interface Software and Technology (UIST 2002), ACM, 2002, p. 181-189.
- Pinhanez C. "The everywhere Displays Projector: A Device to Create Ubiquitous Graphical Interfaces". In Proc. of the 3rd International Conference on Ubiquitous Computing (Ubicomp 2001), Atlanta Sept. 2001, Abowd G., Brumitt B. and Shafer S. Eds., Springer, LNCS 2201, p. 315-331.
- Piper B., Ratti C., Ishii H. "Illuminating Clay: a 3D Tangible Interface for Landscape Analysis". In Proc. of the ACM conf. On Human Factors in Computer Human Interaction (CHI2002), ACM, Minneapolis, Minnesota, 2002, p. 355-362.
- Rauterberg M. et al. "BUILT-IT: A Planning Tool for Consruction and Design". In Proc. Of the ACM Conf. In Human Factors in Computing Systems (CHI98) Conference Companion, ACM, 1998, p. 177-178.
- Rekimoto J. "Pick-and-Drop: A Direct Manipulation Technique for Multiple Computer Environments". In Proceedings of User Interface Software and Technology (UIST 1997), ACM, 1997, p. 31-39.

- Rekimoto J., Masanori S. "Augmented Surfaces : A Spatially Continous Workspace for Hybrid Computing Environments". In Proc. of the ACM conf. On Human Factors in Computer Human Interaction (CHI99), ACM, 1999, p.378-385.
- Rekimoto Y., Ullmer B., Oba H. "DataTiles: A Modular Platform for Mixed Physical and Graphical Interactions". *In Proc. of the ACM conf. On Human Factors in Computer Human Interaction (CHI2001)*, ACM, Seattle, 2001, p. 269-276.
- Rekimoto Y. "Smartskin: An Infrastructure for Freehand Manipulation on Interactive Surfaces". In Proc. of the ACM conf. On Human Factors in Computer Human Interaction (CHI2002), ACM, 2002, p. 113-120.
- Streitz N., Tandler P., Müller-Tomfelde C., Konomi S. "Roomware: Towards the Next Generation of Human-Computer Interaction based on an Integrated Design of Real and Virtual Worlds". In Human-Computer Interaction in the New Millenium, Carroll J. (Ed.), Addison-Wesley, 2001, p. 553-578.
- Tandler P. "Software Infrastructure for Ubiquitous Computing Environments: Supporting Synchronous Collaboration with Heterogenous Devices". In Proc. of the 3rd International Conference on Ubiquitous Computing (Ubicomp 2001), Atlanta Sept. 2001, Abowd G., Brumitt B. and Shafer S. Eds., Springer, LNCS 2201, p. 96-115.
- Thevenin D., Coutaz J. "Plasticity of User Interfaces: Framework and Research Agenda". In Proc. Interact99, Edinburgh, Sasse A. and Johnson C. Eds, IFIP IOS Press Publ., 1999, p.110-117.
- Ullmer B., Ishii H. "The MetaDESK: Models and Prototype for Tangible User Interfaces". In Proceedings of User Interface Software and Technology (UIST 97), ACM, 1997, p. 223-232.
- Wellner P., Mackay W., Gold R. (Eds). "Computer-Augmented Environments: Back to the Real World". Communication of the ACM, ACM, 1993, 36(7).